# 5<sup>th</sup> Grade Boys

Pool A	W	L	Pool B	$\underline{\mathbf{w}}$	L	Pool C	W	L
1. OK UPC Elite	2 II	I	<ol><li>KS River City Thunder</li></ol>	4	III	9. OK Spencer Cougars	3 I	II
2. KS Players	1III		6. OK Bulldogs	1III		10. NLHA- Fair	1 III	
3. TX Champions	3 I	II	7. NE CSS 5 <sup>th</sup>	3 I	II	11. OK Balltime 2021	2 II	I
4. OK Burners Elite	4	III	8. IA AIA 5 <sup>th</sup>	2 II	I	12. CO Springs Elite	4	III

Pool D	<u>W</u>	L	Pool E	$\mathbf{w}$	L	Pool F	<u>W</u>	<u>L</u>
13. Wichita Lakers	4	III	17. Emporia Jr. Spartans	1 III		21. Hutch Spark	2 II	I
14. KS Oz Elite	3 I	II	18. KS Cross Court Crusaders	4	III	22. JC Hoops	1 III	
15. OK United Elite	2 II	I	19. Team Beatrice 11's- NE	2 II	I	23. CO Hawks	4	III
16. MO Seminoles Elite	1III		20. OK- Woodward Boomers	3 I	II	24. OK Broken Arrow Blitz	3 I	II

Pool G	$\underline{\mathbf{W}}$	L	Pool H	W	<u>L</u>	Pool I	<u>W</u>	<u>L</u>
25. Topeka Lakers Elite	2 II	I	29. NLHA-KS	3II	I	33. Mid Kansas	1 III	
26. MO Tigers	4	III	30. Mac Thunder	2II	I	34. OK PC Heat	3 I	II
27. OK Christ 1st Angels	3 I	II	31. KS BC Thunder	4	III	35. Burlingame Bearcats	4	III
28. CO North Metro Ballers	1III		32. OK Pressure	1II	I	36. Wichita Chaos	2 II	I

Pool J	$\mathbf{W}$	<u>L</u>
37. Maize Rockets	2 II	I
38. CO Lil Kings	4 I	II
39. NE CNBA Black	1 II	I
40. OK Burners Select	3 I	II

All Games played at the Farha Center in Wichita (YMCA).

Top 2 teams in pools A-D to Bracket A. Others to Bracket B

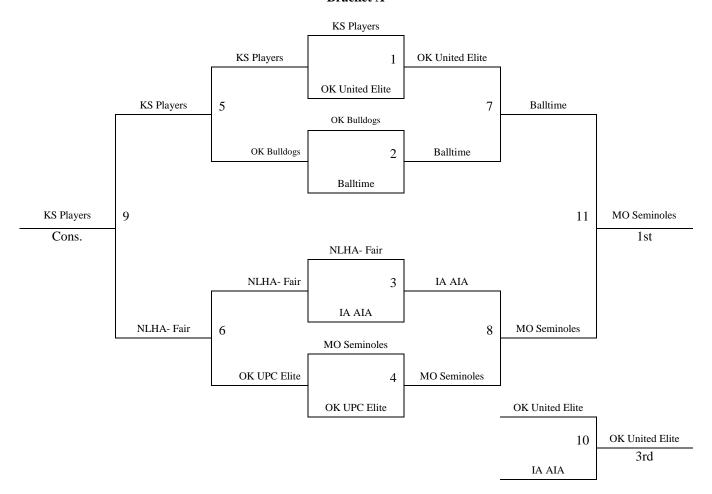
The top 2 teams in pools E-J to Bracket B. Others to Bracket C.

			Tie Breaker – 2 w	ay – Head to Head;	3 way – Coin Flip			
Friday	Farha 5	Farha 6	Farha 7	Farha 8	Farha 1	Farha 2	Farha 3	Farha 4
3:15	<mark>33</mark> -34	35- <mark>36</mark>	<mark>37</mark> -38	<mark>39</mark> -40				
4:20	<mark>17</mark> -18	<mark>19</mark> -20	25-26	29- <mark>30</mark>				
5:25	21- <mark>22</mark>	1- <mark>2</mark>	27- <mark>28</mark>	31- <mark>32</mark>				
6:30	23- <mark>24</mark>	34- <mark>36</mark>	<mark>3</mark> -4	38- <mark>40</mark>				
7:35	9- <mark>10</mark>	<mark>11</mark> -12	37- <mark>39</mark>	5- <mark>6</mark>				
8:40	<mark>29</mark> -31	<mark>21</mark> -23	<mark>34</mark> -35	<mark>17</mark> -19				
9:45	30- <mark>32</mark>	<mark>22</mark> -24	13- <mark>14</mark>	18- <mark>20</mark>				
Saturday	Farha 5	Farha 6	Farha 7	Farha 8	Farha 1	Farha 2	Farha 3	Farha 4
8:00	<mark>25</mark> -27	<mark>33</mark> -35	15- <mark>16</mark>	7- <mark>8</mark>				
9:05	26- <mark>28</mark>	<mark>1</mark> -3	<mark>2</mark> -4	9- <mark>11</mark>				
10:10	13- <mark>15</mark>	10-12	<mark>33</mark> -36	5- <mark>7</mark>				
11:15	14- <mark>16</mark>	<mark>37</mark> -40	<mark>38</mark> -39	<mark>6</mark> -8				
12:20	25- <mark>28</mark>	26- <mark>27</mark>	<mark>29</mark> -32	<mark>30</mark> -31				
1:25	<mark>21</mark> -24	<mark>22</mark> -23	<mark>17</mark> -20	18- <mark>19</mark>				
2:30	<mark>1</mark> -4	<mark>2</mark> -3	5- <mark>8</mark>	<mark>6</mark> -7				
3:35	<mark>9</mark> -12	10-11	13- <mark>16</mark>	14- <mark>15</mark>				
4:40	G41 38	G42 31	G43	G44 18				
5:45	G12 <mark>37</mark>	G13 <mark>28</mark>	G14 <mark>25</mark>	G15 <mark>19</mark>				
6:50	G17 <mark>17</mark>	G18 <mark>22</mark>	G21 <mark>5</mark>	G22 <mark>33</mark>				
7:55	G19 <mark>28</mark>	G16 <mark>3</mark>	G23 <mark>14</mark>	G20 <mark>9</mark>				
9:00	G1 <mark>15</mark>	G2 <mark>11</mark>	G3 <mark>8</mark>	G4 <mark>16</mark>	G45 <mark>38</mark>	G46 <mark>31</mark>	<mark>G47</mark>	G48 <mark>40</mark>
Sunday	Farha 5	Farha 6	Farha 7	Farha 8	Farha 1	Farha 2	Farha 3	Farha 4
8:00	G24 <mark>3</mark>	G25 <mark>28</mark>	G26 <mark>9</mark>	G27 14				
9:05	G34 <mark>13</mark>	G35 <mark>7</mark>	G36 <mark>32</mark>	G37 <mark>4</mark>				
10:10	G5 <mark>2</mark>	G6 <mark>10</mark>	G7 <mark>11</mark>	G8 <mark>16</mark>				
11:15	G49 <mark>38</mark>	G57 <mark>24</mark>	G58	G55				G54 <mark>20</mark>
12:20	G50 <mark>29</mark>	G30 <mark>28</mark>	G31 <mark>5</mark>	G28 <mark>30</mark>				G29 <mark>39</mark>
1:25	G11 <mark>16</mark>	G10 <mark>15</mark>	G38 <mark>7</mark>	G39 <mark>32</mark>				G9 <mark>2</mark>
2:30	G59 <mark>30</mark>	G53 <mark>38</mark>	G52 40	G51 <mark>34</mark>				G56 <mark>18</mark>
3:35	G33 <mark>28</mark>	G40 <mark>7</mark>	G32 <mark>3</mark>					
4:40	-							

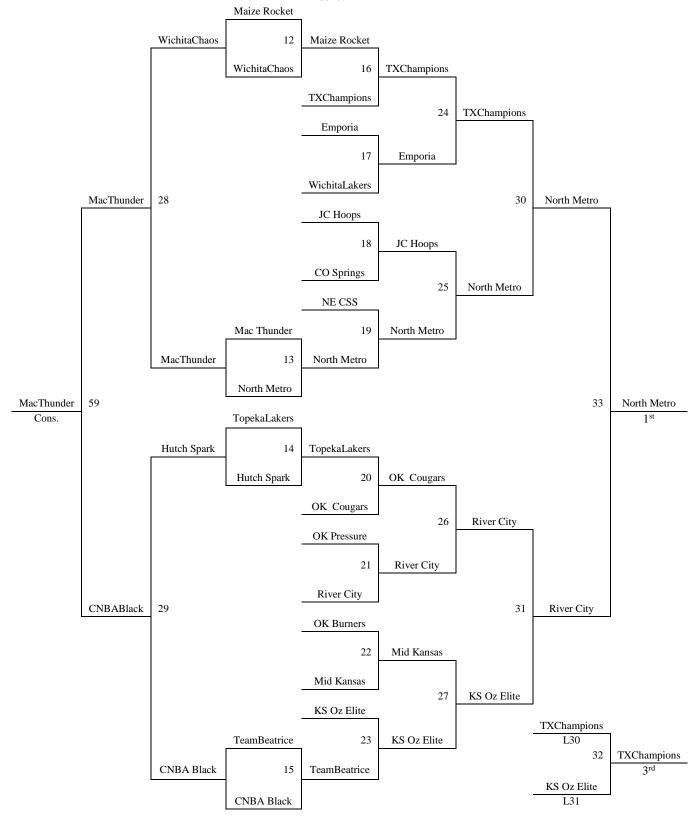
Games played at the Farha Center (YMCA) in Wichita, KS.

Please visit <u>www.mayb.com</u> to ensure you are looking at the most up to date schedule!

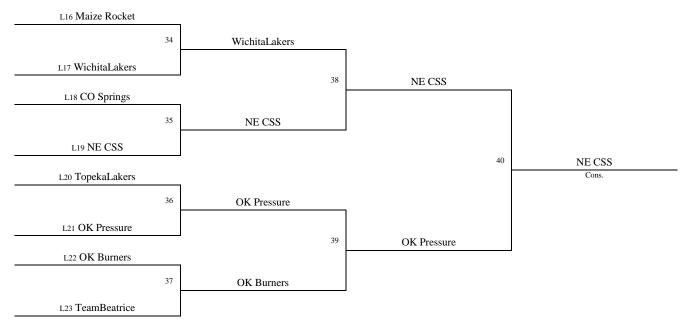
# 5<sup>th</sup> Grade Boys Bracket A



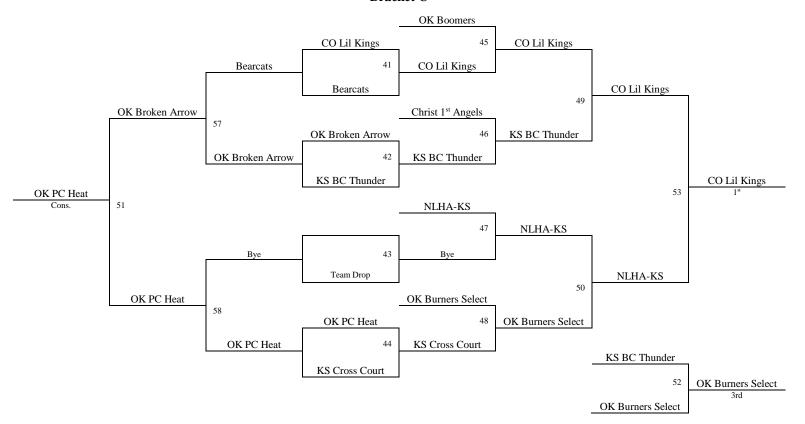
# 5<sup>th</sup> Grade Boys Bracket B

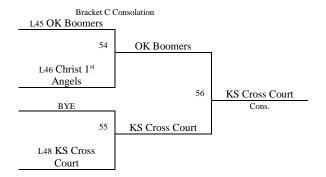


# 5<sup>th</sup> Grade Boys Bracket B - Consolation



## **Bracket C**





# 5th Grade Girls

Pool A	$\underline{\mathbf{W}}$	L	Pool B	$\underline{\mathbf{W}}$	L	Pool C	<u>W</u>	L
1. CO Hornets	3 I	II	5. KS CIA Elite	1III		9. Team KC Hoops	2 II	I
2. OK Stampede	4	III	6. OK Lady Knights 2021	2 II	I	10. Lady Impact	1III	
3. Pretty Girls	1 III		7. EJ Hoops	4	II	11. KS Chaos	4	III
4. NE Lazers Gold	2 II	I	8. OK Attack	3 I	II	12. Western IA Express- Rasmussen	3 I	II

Pool D	W	L	Pool E	W	L	Pool F	W	L
13. AR Lady Scrappers	1 II	I	17. MO Valley Magic	1III		21. Andover Storm	1 III	
14. NE Lazers 5 Black	4 I	II	18. Warrior Hoops	2 II	I	22. Jr. Spartans	4	III
15. OK Lady Jazz	2 II	I	19. Burlingame Dynamite	4	III	23. KS NLHA Asics - Kennedy	3 I	II
16. CO CBC U11 Elite	3 I	II	20. Western IA Express- Neilson	3 I	II	24. NE Heartland	2 II	I

Pool G	W	L	Pool H	$\mathbf{W}$	L	Pool I	$\mathbf{W}$	L
25. OK Swarm Pride 2021	1III		29. KS Crush	4	III	33. BGC Lady All-Stars	1 II	I
26. McPherson Lady Pups	4	III	30. Western IA Express- Bracker	2 II	I	34. AR Aces	2 II	I
27. KS Eclipse BB	2 II	I	31. Frankfort Wildcats- KS	3 I	II	35. Alley Cats	3 II	I
28. KC Fieldhouse Falcons	3 I	II	32. Hugoton Hurricanes	1III		36. Tigers - KS	4 I	II

All Games played at Halstead HS, Halstead MS, Hesston College, Hesston MS and Maize MS.

The top 2 teams in pools A-D to Bracket A. Others to Bracket B.

The top 2 teams in pools E-I to Bracket B. Others to Bracket C.

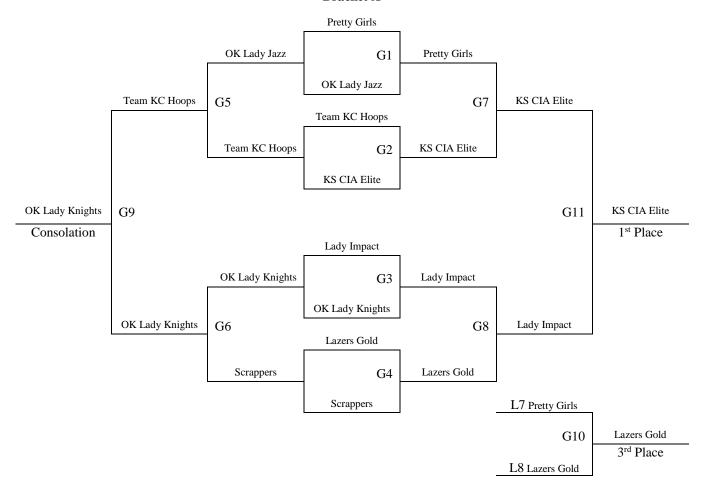
Tie Breaker – 2 way – Head to Head; 3 way – Coin Flip

Friday	Hal HS 1	Hal HS 2	Hal MS 1	Hal MS 2	Maize MS 1	Maize MS 2	Hes Col 2	Hes MS
2:10	<mark>25</mark> -26	<mark>27</mark> -28	-	-	<mark>33</mark> -34	<mark>35</mark> -36	-	-
3:15	29- <mark>30</mark>	31- <mark>32</mark>	-	-	<mark>21</mark> -22	23- <mark>24</mark>	-	-
4:20	17-18	19- <mark>20</mark>	-	-	33- <mark>35</mark>	<mark>34</mark> -36	-	-
5:25	<mark>1</mark> -2	<mark>3</mark> -4	-	-	<mark>21</mark> -23	22- <mark>24</mark>	-	-
6:30	<mark>5</mark> -6	7- <mark>8</mark>	-	ı	<mark>33</mark> -36	<mark>34</mark> -35	-	-
7:35	13- <mark>14</mark>	<mark>15</mark> -16	=	ī	<mark>21</mark> -24	22- <mark>23</mark>	-	-
8:40	9- <mark>10</mark>	11- <mark>12</mark>	=	ī	<mark>25</mark> -27	26- <mark>28</mark>	-	-
9:45	13-15	14- <mark>16</mark>	-	-	29- <mark>31</mark>	30- <mark>32</mark>	-	-
Saturday	Hal HS 1	Hal HS 2	Hal MS 1	Hal MS 2	Maize MS 1	Maize MS 2	Hes Col 2	Hes MS
8:00	<mark>17</mark> -19	<mark>18</mark> -20	-	-	<mark>25</mark> -28	26- <mark>27</mark>	-	-
9:05	13-16	14- <mark>15</mark>	-	-	29- <mark>32</mark>	<mark>30</mark> -31	-	-
10:10	1- <mark>3</mark>	2- <mark>4</mark>	-	-	-	-	-	-
11:15	<mark>5</mark> -7	<mark>6</mark> -8	-	-	-	-	-	-
12:20	<mark>9</mark> -11	10 <mark>-12</mark>	-	-	-	-	-	-
1:25	<mark>17</mark> -20	<mark>18</mark> -19	-	-	-	-	-	-
2:30	1- <mark>4</mark>	2- <mark>3</mark>	<mark>5</mark> -8	<mark>6</mark> -7	-	-	G38 <mark>36</mark>	G12 <mark>34</mark>
3:35	<mark>9</mark> -12	10-11	G16 <mark>14</mark>	G13 <mark>27</mark>	-	-	G39 <mark>22</mark>	-
4:40	G17 <mark>8</mark>	G21 <mark>16</mark>	-	-	-	-	G15 <mark>1</mark>	-
5:45	G18 <mark>25</mark>	G22 <mark>18</mark>	-	-	-	-	G20 <mark>32</mark>	-
6:50	G1 <mark>3</mark>	G2 <mark>5</mark>	-	-	-	-	G19 <mark>12</mark>	-
7:55	G3 <mark>10</mark>	G4 <mark>4</mark>	-	-	-	-	G40 <mark>12</mark>	-
9:00	G23 <mark>17</mark>	G46 <mark>19</mark>	-	-	-	-	G41 <mark>23</mark>	-
10:05	G24 <mark>21</mark>	G43 <mark>35</mark>	-	-	-	-	G42 <mark>28</mark>	-
Sunday	Hal HS 1	Hal HS 2	Hal MS 1	Hal MS 2	Maize MS 1	Maize MS 2	Hes Col 2	Hes MS
8:00	G25 7	G26 2	-	-	-	-	G44 20	-
9:05	G27 1	G28 25	-	-	-	-	G45 35	-
10:10	G29 12	G30 18	-	-	-	-	G49 <mark>26</mark>	-
11:15	G5 <mark>9</mark>	G6 <mark>6</mark>	-	-	-	-	G50 <mark>31</mark>	-
12:20	G7 <mark>5</mark>	G8 <mark>10</mark>	-	-	-	-	G47 <mark>28</mark>	-
1:25	G33 <mark>25</mark>	G34 <mark>12</mark>	-	-	-	-	G51 <mark>26</mark>	G31 <mark>21</mark>
2:30	G10 <mark>4</mark>	G9 <mark>6</mark>	-	-	-	-	G48 <mark>20</mark>	G32 <mark>7</mark>
3:35	G37 <mark>25</mark>	G36 <mark>18</mark>	-	-	-	-	-	G14 <mark>24</mark>
4:40	G11 <mark>5</mark>	-	-	-	-	-	-	G35 <mark>21</mark>
5:45	-	-	-	-	-	-	-	-

Games played at Halstead High School and Halstead Middle School in Halstead, KS and Hesston College and Hesston Middle School in Hesston, KS and Maize MS in Maize, KS.

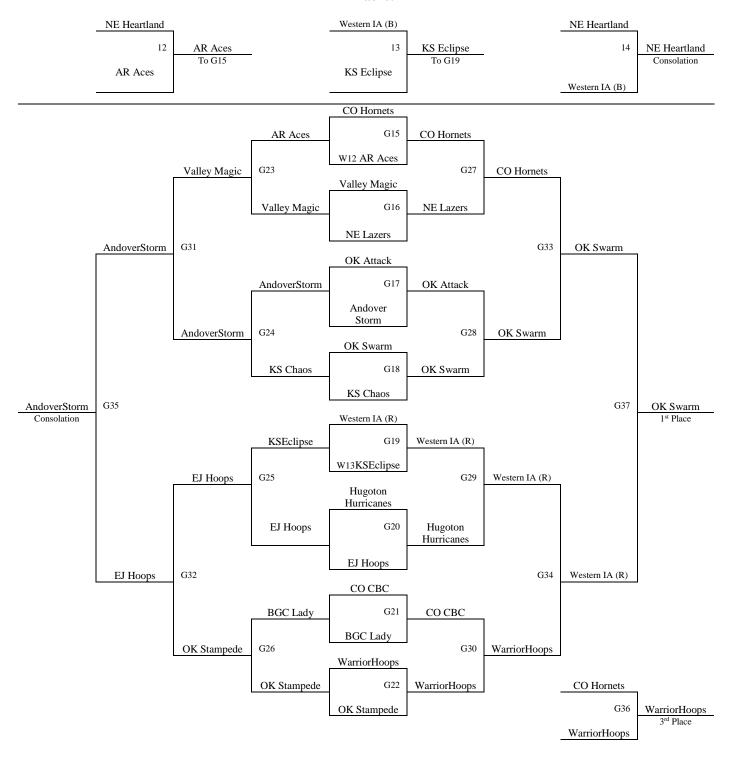
Please visit www.mayb.com to ensure you are looking at the most up to date schedule!

# 5<sup>th</sup> Grade Girls Bracket A

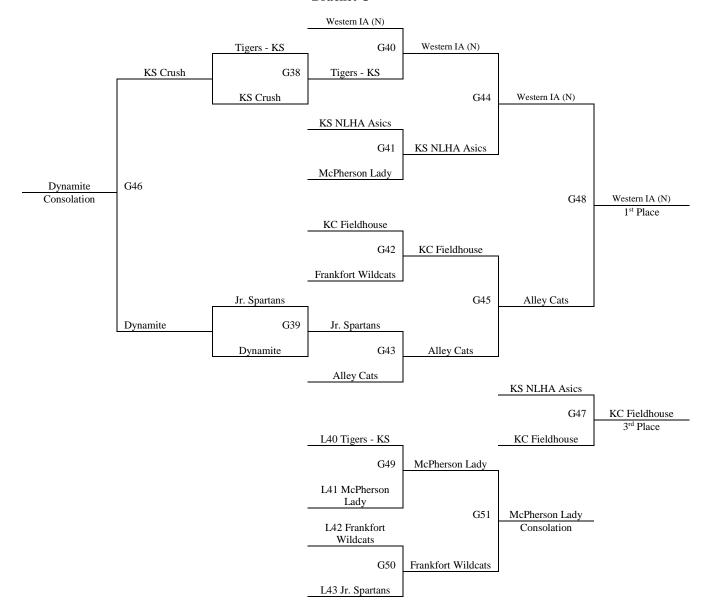


## 5th Grade Girls - Cont.

#### **Bracket B**



# 5<sup>th</sup> Grade Girls Bracket C



## **Gym Directions 2014**

# PLEASE ALLOW PLENTY OF TRAVEL TIME TO YOUR FIRST GAME; ROAD CONSTRUCTION MAY SLOW DOWN TRAVEL.

Below are directions to our various playing sites for 2014. Kansas is a rural state, so remember some driving time is required. Allow time when locating your game site. If you have specific questions please do not hesitate to call our offices at 316-284-0354 and do not hesitate to ask local people for directions. All directions are from I-135 North & South from Wichita to Salina. There are shorter ways if you take smaller highways.

## Andover:

## Andover High School: 1744 N. Andover Rd. Andover, KS 67002

From the west take 21st St. out of Wichita east into Andover-to-Andover Road. Turn right (south) for 4 blocks and you will see the high school on the east side of the road.

From the north: take I-135 south to the 29<sup>th</sup> St./K-96 exit. Go east on K-96 bypass to 21<sup>st</sup> St., turn east (left) and go to Andover Road. Turn right (south) for 4 blocks and you will see it on the east side of the road.

#### Andover Central High School: 603 E. Central Andover, KS 67002

From the west: take Central St. out of Wichita into Andover. Go 2 blocks east of Andover Road and the school is on the south side of the street.

From the north: take I-135 south to the 29<sup>th</sup> St./K-96 exit. Go east on K-96 bypass to 21<sup>st</sup> St., turn east (left) and go to Andover Road. Turn right (south) and go 2 miles to central. Turn left (east) for 2 blocks and you will see the school on the south side of the road.

# Augusta:

# Augusta High School: 2020 Ohio. Augusta, KS 67010

From North I-35 take Exit 11A to El Dorado on HW 254. Right after Towanda take Ohio St Exit South towards Augusta. You will see signs. HS is on East side of road.

#### Augusta Middle School 1001 State St. Augusta, KS 67010

From North I-35 take Exit 11A to El Dorado on HW 254. Right after Towanda take Ohio St Exit South towards Augusta. Take a slight right onto Kelly Ave. Turn left onto State St. The middle school is on the right.

# **Benton: (Circle Middle School)**

Circle MS: 14697 West SW 20<sup>th</sup>, Benton, KS 67017 (If map-questing, this gym is technically in BENTON)
If coming from the North on I-135: Take exit 14. Take a left on 61<sup>st</sup> ST leads to ramp for Hwy 254. Take HWY 254 to Benton exit. Turn South into town. Turn right at the first opportunity.

If coming from the South on I-135: Take exit 11A (Hwy 254). Take HWY 254 to Benton Exit. Turn South into town. Turn right at the first opportunity. Located on the far west side of Benton. Can see the school from HWY 254. New brick building.

#### El Dorado:

# El Dorado HS/Rec. Center: 401 McCollum Rd. El Dorado, KS 67042

As you enter town on Central travel East to Main St. North on Main Street to the North edge of town. East on McCollum. If construction on McCollum, turn right one block south of McCollum. PARK IN WEST PARKING LOT BY THE HIGH SCHOOL ENTRANCE.

#### Halstead:

## Halstead Middle School (2 Gyms)-Halstead High School (2 Gyms)- Same Campus

4 Gyms located in Halstead. (520 W. 6th, Halstead, KS)

Take Highway 50 exit west from I-135. Take the Halstead exit by the cemetery. This road becomes Halstead Main Street. Stay on Main until 4 way stop. Turn West on 6<sup>th</sup> St. at the 4 way stop. You will see the schools on the south side of the road.

#### **Hesston:**

Hesston HS: 200 N. Ridge Rd. Hesston, KS 67062

From I-135, Exit 40 west to Ridge Road. Turn south 4-5 blocks. High School is on east side of road.

Hesston MS: 100 N. Ridge Rd. Hesston, KS 67062

From I-135, Exit 40 west to Ridge Road. Turn south 5-6 blocks. Middle School is south of High School.

Hesston College: 325 College Dr. Hesston, KS 67062

From I-135, Exit 40 west to Ridge Road. Turn south completely through town. Turn west on Hickory to the west edge of town. Turn back to the north on last block in town. College gyms are about 4 blocks north. Use parking lot north of baseball field.

#### **Hutchinson:**

Hutchinson High School (Salthawk Activity Center #1 & #2): 1401 N. Severence. Hutchinson, KS 67501
Coming from the north take Highway 61 exit 58 to Hutchinson. From south or east from I-35 take Exit 30 by the Newton hospital. Take Highway 50 west to Hutchinson. Coming from the west follow Highway 50 to Hutchinson. If your coming from the east or the west turn North on Highway 61. From Highway 61 continue until 11<sup>th</sup> Avenue. Take 11<sup>th</sup> Avenue west to Severance. Turn north 1 block.

JV Gym & HS 1 & 2 enter through new High School building on north side of street.

North gym: Just a little north of the Activity Center. Continue north on Severence until 14<sup>th</sup> St and gym is on the west side of the road.

**Hutchinson 7<sup>th</sup> Center: 210 E. Avenue A. Hutchinson, KS 67501** Follow directions to Hutchinson then follow Highway 61 to Avenue A. Go West on Avenue A. The address is 210 E. Avenue A and will be 2 blocks shy of Main St.

**Hutchinson 8<sup>th</sup> Center:** 200 W. 14<sup>th</sup> Avenue Hutchinson, KS 67501. Follow directions to Hutchinson and then follow Highway 61 to 11<sup>th</sup> St. turn left (west). Go to Main St. and go north to 14<sup>th</sup> St. Turn right.

**Hutch Elementary (Morgan Elementary School) 100 West 27<sup>th</sup> Avenue, Hutchinson, KS 67501** Follow directions to Hutchinson and then follow Highway 61 to E 30<sup>th</sup> Ave. continue west, turn left on N. Adams St. the school will be on the left.

#### Maize:

Maize Central Elementary School: 304 W Central St., Maize, KS 67101

**From US 54/Kellog**g head north on Maize Rd. about 8 miles. Turn west on 45<sup>th</sup> St. N. (Due to closing of Maize Rd. between 45<sup>th</sup> St. N. and 53<sup>rd</sup> St. N., drive 1 mile. Turn north onto 119<sup>th</sup> St for about ½ a mile. Turn east onto Central St., drive for about ¼ a mile. The school will be on the north side of the road, follow the school road around to the back. Entrance to the gym is on the northeast side.

**From I-135** take 235 West. This exit is located on the north side of Wichita and is exit #11B. From 235 take exit 13, 96 West. This will take you towards Hutchinson. Go 8 miles on 96W and then take the Maize exit. After exiting 96 turn left under the overpass to 4 way stop and turn left at 4 way stop. You should now be heading south on Maize Road for approximately 1 mile to get to Central Ave. in Maize. Turn right and you will be at Central Elem.

## Maize High School: 11600 W 45th St N. Maize, KS 67101

**From US 54/Kellogg** head north on Maize Rd. <u>about 8 miles</u>. Turn west on 45<sup>th</sup> St. and drive about 1/2 mile, the school is located on the north side of 45<sup>th</sup> St. At MHS do not park up front. You will be ticketed. Entrance is on east side of HS. Be aware of the one-way entrances to parking.

**From I-135** take 235 West. This exit is located on the north side of Wichita and is exit #11B. From 235 take exit 13, 96 West. This will take you towards Hutchinson. Go 6 miles on 96W and then take the Ridge Rd. exit. After exiting 96W, turn left under the overpass, go south on Ridge Rd about 1 mile to 37<sup>th</sup> St. N. (There is a Kwik Shop located on the southeast corner of the intersection). Turn west onto 37<sup>th</sup> St., drive 2 miles to Maize Rd. Turn north onto Maize Rd. and drive 1 mile to 45<sup>th</sup> St. N. Turn west on 45<sup>th</sup> St. N. and drive about 1/2 mile, the school is located on the north side of 45<sup>th</sup> St. At MHS do not park up front. You will be ticketed. Entrance is on east side of HS. Be aware of the one-way entrances to parking.

Maize Middle School: 4600 N. Maize Rd. Maize, KS 67101

From US 54/Kellogg head north on Maize Rd. <u>about 8 miles.</u> Turn east on 45<sup>th</sup> St. N. The school is located on the corner of Maize Rd. and 45<sup>th</sup> St. N.

**From I-135** take 235 West. Use the same directions as Maize High School. Maize Middle School is located at the corner of Maize Rd. and 45<sup>th</sup> St. N.

#### Maize South High School: 3701 N. Tyler, Wichita, KS 67205

**I-135 North or South**, take exit 11B for I-235/96. Merge onto I-235 S. Take exit 13 for 96 West toward Valley Center/Hutchinson. Keep left at the fork to continue toward KS-96 W and merge onto KS-96W. Take the Ridge Rd. exit and turn left and head South on Ridge Road. Turn right at W 37<sup>th</sup> St. N. Turn left at N. Tyler Road. School is on your right when looking south. Use first entrance on the right to enter to the High School.

#### **Maize South Middle School:**

Follow the directions to Maize South High School, after turning left at N Tyler Road the middle school is just past the high school.

#### **Newton:**

Bethel College: 300 E 27th St Newton, KS 67114

Exit 34 south on Main 2-3 blocks. School on east side of road.

## Newton HS 900 W. 12th Newton, KS 67114

Exit 34 south on Main to 12<sup>th</sup> St. West on 12<sup>th</sup> high school on north side of road. Use Boyd Avenue to west of high school to get to the north/west entrance of the school. Park in lot West of the school. Use West Entrance.

## Lindley Hall behind Santa Fe Middle School 130 W. Broadway Newton, KS 67114

Exit 31 from the South and Exit 31 from the North, use roundabout, head west on Broadway. Cross Main Street 1 block. Santa Fe MS is on north side of road. Turn north on Poplar.

## Chisholm Middle School: 900 E. 1st Street Newton, KS 67114

Exit 31 from North or South. From North exit, use roundabout and continue south on access road next to highway. Come to second roundabout, head west on 1st street, Chisholm will be on your right.

From South exit, use roundabout and head west on 1st Street, Chisholm will be on your right.

## **Nickerson:**

#### Nickerson High School 305 S. Nickerson St. Nickerson, KS 67561

Follow directions to Hutchinson High School then go west on 11<sup>th</sup> to Main. Turn south on Main to 5<sup>th</sup> St. (Highway 96) then go west to Nickerson. In Nickerson, turn left at stoplight. Turn right at north edge of school. Gyms are behind the school.

#### Towanda:

Same exits as El Dorado, Towanda is 5-6 miles west of El Dorado just off of 254. From 135 on 254 heading towards El Dorado, take River Valley Rd to Towanda and East thru town.

#### Circle HS: 905 Main Street Towanda, KS 67144

From El Dorado to Towanda take 254 West to Ohio St Exit. Look for Towanda sign, take right on to Main St and head West to school. HS on South side of road. A little tricky exit here.

## Wichita:

#### Bishop Carroll High School: 8101 W. Central Avenue. Wichita, KS 67212

From I-135 take I-235 West-Exit #11B. Stay on 235 to Central St. exit-follow signs to Central-turn west on Central. BCHS is approximately 2 miles on the south side of the road Enter gyms on west side of school.

#### Farha Center: 3405 S. Meridian Wichita, KS 67217

From US 54/ Kellogg travel south on I-235 to the S. Meridian exit, then turn North on S. Meridian to YMCA entrance, turn West, follow the long winding road to the Farha Center. (Farha Center is located to the West of the YMCA center, they are two different buildings)

#### Campus High School 2100 W. 55th St. South. Wichita, KS 67217

I-135 North or South to 47<sup>th</sup> St South Exit. Go West on 47<sup>th</sup> Street 2 miles to South Meridian. Go South on Meridian 1 mile. East on 55<sup>th</sup> Street South to gym parking lot.

## Goddard HS 2500 S. 199th St. West. Goddard, KS 67052

From the south take exit 42 toward I-235, take exit 1C to merge onto I-235N. Take exit 7B, turn left onto N Goddard Rd, continue to S 199<sup>th</sup> St. W. The high school will be on the left.

From the north take exit 11B onto I-235 S. Take exit 7B toward Kellogg Ave. Turn left onto N Goddard Rd. Continue onto S 199<sup>th</sup> St. W. The high school will be on the left. – Enter on the NE side of the building

#### **Goddard Middle School**

Follow the directions to Goddard HS, the Middle School is just past the High School on S 199<sup>th</sup> St. W. – Enter on the NE side of the building.

#### Goddard Discovery School - 301 S. Main St. Goddard, KS 67052

From the north take exit 11B onto I-235 S. Take exit 7B toward Kellogg Ave. Turn left onto Main St. The school will be on the left.

From the south take exit 42 to merge onto I-135 N. Take exit 1C on the left to merge onto I-235. Take exit 7B toward Kellogg Ave. Turn left onto Main St. The school will be on the left. – Look for the Circle Building.

#### Goddard - Amelia Earhart Elementary School - 19201 W 23rd St. Goddard KS 67052

Goddard - Oak St. Elementary School - 501 N. Oak St. Goddard, KS 67052

#### Havsville Middle School: 900 W Grand Avenue, Havsville, KS 67060

I-135 North or South to 47<sup>th</sup> Street South exit, west on 47<sup>th</sup> Street 2 miles to South Meridian. South on Meridian 3 miles. East on Grand Avenue (71<sup>st</sup> Street South) ½ mile. Haysville MS is on the north side of the street.

## Haysville West Middle School: 1956 W. Grand Ave. Haysville, KS 67060

<u>I-35</u> North or South to the Haysville Exit, West on 71<sup>st</sup> St. (Grand Ave.) approximately 4 miles past S. Meridian Avenue, Haysville West Middle School will be on the North side.

<u>I-135</u> South continue on to <u>I-35</u> to the Haysville Exit, West on 71<sup>st</sup> St. (Grand Ave.) approximately 4 miles past S. Meridian Avenue. Haysville West Middle School will be on the North side.