## 2012 Summer Kickoff June 8-10, 2012 7<sup>th</sup> Grade Boys

Pool A	$\mathbf{W}$	L	Pool B	$\mathbf{W}$	L	Pool C	$\mathbf{W}$	L
1. Prime Time Players	II	I	5. NE CSS Blue		III	9. CO A.C.C.E.S. 13U		III
2. MO Rockets	I	II	6. Wichita Kings	I	II	10. OK Burners Elite	I	II
3. OK Shock Red		III	7. CO Force (JJ)	III		11. CNBA-Black	II	I
4. CO Hawks	III		8. AZ Magic	II	I	12. NE NEN Warriors	III	

Pool D	W	L	Pool E	W	L	Pool F	W	L
13. NLHA Black	III		17. Topeka Blues	II	I	21. CO Rebels	I	II
14. CO String Music		III	18. OK Pressure	I	II	22. CO Empire BB		III
<ol><li>CO Billups Select</li></ol>	I	II	19. CO Billups Elite	III		23. Tulsa Wildcats	III	
16. Team NE Express	II	I	20. OK Woodward Boom		III	24. NE CSS-Red	II	I

Pool G	<u>W</u>	L	Pool H	$\underline{\mathbf{W}}$	<u>L</u>	Pool I	<u>W</u>	<u>L</u>
25. St. John Tigers	III		29. Wichita Attack		III	33. Emporia Spartans	I	II
26. Hesston KS	II	I	30. Topeka Heat	I	II	34. KC Premiere-Black	I	II
27. OK Shock-White	I	II	31. CNBA-White	III		35. Augusta Orioles	I	II
28. CO TNT		III	32. NE Team Beatrice	II	I	36. Derby KS	III	

Pool J	W	L	Pool K	W	L	Pool L	$\mathbf{W}$	L
37. Newton Railers		III	41. Maize Thunder	II	II	45. Conway Springs		IIII
38. Renwick Swish	II	I	42. CC Tigers	I	III	46. Wichita Heat	I	III
39. Wichita Wild	I	II	43. KS Bluestreaks		IIII	47. NLHA Orange	IIII	
40. CO Dream	III		44. KS Jr. Crusaders	IIII		48. Wichita Warriors	II	II
			50. OK Shawnee	III	I	49. KC Dragons	III	I

All games played at Campus HS, Haysville MS, Haysville MS West, and the Farha Center (YMCA).

The top 2 teams in pools A-F to bracket A. Others to Bracket B.

The top 2 teams in pools G-L to bracket B. Others to Bracket C.

Tie Breaker – 2 way – Head to Head; 3 way – Coin Flip

2012 Summer Kickoff June 8-10, 2012 7<sup>th</sup> Grade Boys

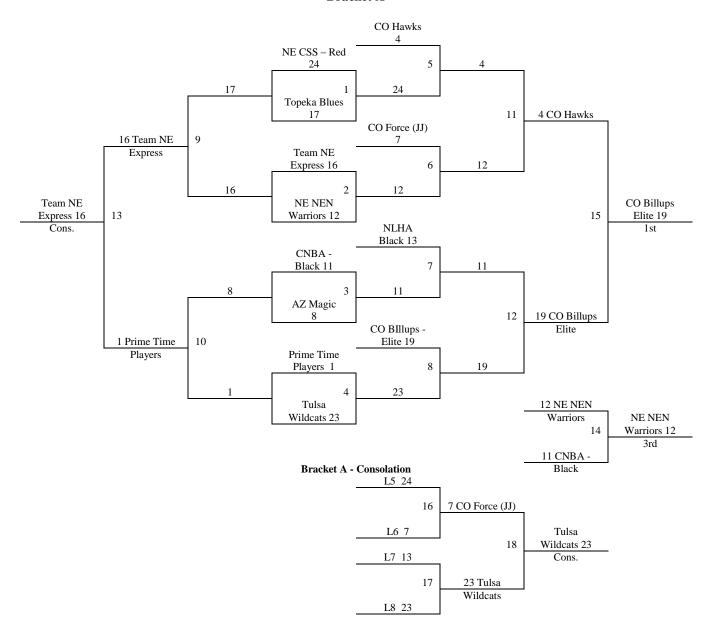
Friday	Campus HS 1	Campus HS 2	Hays MS West	Farha 3	Farha 4	Haysville MS 1	Haysville MS 2
5:25	5- <mark>6</mark>	<mark>25</mark> -26	9- <mark>10</mark>	<mark>41</mark> -42	43- <mark>44</mark>	45- <mark>46</mark>	<mark>47</mark> -48
6:30	<mark>7</mark> -8	<mark>33</mark> -34	3- <mark>4</mark>	37- <mark>38</mark>	39- <mark>40</mark>	29- <mark>30</mark>	<mark>31</mark> -32
7:35	<mark>17</mark> -18	<mark>19</mark> -20	<mark>1</mark> -2	-	-	45- <mark>47</mark>	46- <mark>49</mark>
8:40	<mark>23</mark> -24	33- <mark>35</mark>	10- <mark>12</mark>	-	-	29- <mark>31</mark>	30- <mark>32</mark>
9:45	<mark>21</mark> -22	<mark>27</mark> -28	9- <mark>11</mark>	<mark>41</mark> -43	42- <mark>50</mark>	46- <mark>48</mark>	45- <mark>49</mark>
Saturday							
8:00	5- <mark>7</mark>	6- <mark>8</mark>	<mark>25</mark> -27	37- <mark>39</mark>	38- <mark>40</mark>	<mark>13</mark> -14	15- <mark>16</mark>
9:05	45- <mark>48</mark>	<mark>47</mark> -49	<mark>26</mark> -28	42- <mark>44</mark>	41- <mark>50</mark>	35- <mark>36</mark>	<mark>1</mark> -3
10:10	5- <mark>8</mark>	6- <mark>7</mark>	21- <mark>23</mark>	-	-	13-15	14- <mark>16</mark>
11:15	17- <mark>19</mark>	<mark>18</mark> -20	11- <mark>12</mark>	ı	-	22- <mark>24</mark>	34- <mark>36</mark>
12:20	37- <mark>40</mark>	<mark>38</mark> -39	46- <mark>47</mark>	41- <mark>44</mark>	43- <mark>50</mark>	<mark>13</mark> -16	2- <mark>4</mark>
1:25	<mark>17</mark> -20	48- <mark>49</mark>	9- <mark>12</mark>	29- <mark>32</mark>	30- <mark>31</mark>	14- <mark>15</mark>	33- <mark>36</mark>
2:30	<mark>25</mark> -28	Open	10- <mark>11</mark>	<mark>42</mark> -43	<mark>44</mark> -50	<mark>34</mark> -35	<mark>26</mark> -27
3:35	21- <mark>24</mark>	22- <mark>23</mark>	18- <mark>19</mark>	1	-	1- <mark>4</mark>	<mark>2</mark> -3
4:40	G19 25	G61 29	G24 <mark>9</mark>	1	G21 <mark>36</mark>	G22 14	G23 40
5:45	G20 31	G26 <mark>26</mark>	G60 <mark>39</mark>	G25 <mark>32</mark>	G59 <mark>45</mark>	G58 <mark>42</mark>	G57 <mark>30</mark>
6:50	G1 <mark>24</mark>	G2 12	G32 18	G3 <mark>11</mark>	G4 <mark>23</mark>	G30 <mark>10</mark>	G62 41
7:55	G27 <mark>2</mark>	G28 <mark>6</mark>	G34 <mark>21</mark>	G33 <mark>5</mark>	G29 <mark>36</mark>	G31 <mark>15</mark>	G65 <mark>30</mark>
9:00	G5 <mark>4</mark>	G64 <mark>33</mark>	G67 <mark>29</mark>	G63 <mark>37</mark>	G66 <mark>45</mark>	G68 48	-
10:05	G6 <mark>12</mark>	-	-	G7 <mark>11</mark>	G8 <mark>19</mark>	-	-
Sunday							
8:00	G35 49	G36 <mark>38</mark>	G37 44	G50 25	G51 <mark>20</mark>	G52 9	G53 <mark>32</mark>
9:05	G41 <mark>18</mark>	G42 21	G38 <mark>3</mark>	G39 <mark>6</mark>	G40 <mark>36</mark>	G69 <mark>46</mark>	G70 <mark>33</mark>
10:10	G11 <mark>4</mark>	G12 19	G71 <mark>30</mark>	G9 <mark>16</mark>	G10 <mark>1</mark>	G16 <mark>7</mark>	G17 <mark>23</mark>
11:15	G76 <mark>42</mark>	G77 41	G72 48	G45 <mark>6</mark>	G54 <mark>25</mark>	G55 <mark>9</mark>	G73 <mark>46</mark>
12:20	G46 <mark>21</mark>	G43 49	G44 <mark>44</mark>	G13 <mark>16</mark>	-	G18 23	-
1:25	G15 19	G14 12	G78 <mark>41</mark>	-	-	G56 25	1
2:30	G75 <mark>30</mark>	G74 <mark>29</mark>	G47 <mark>44</mark>	-	-	-	-
3:35	G49 <mark>6</mark>	G48 18	-	-	-	-	-

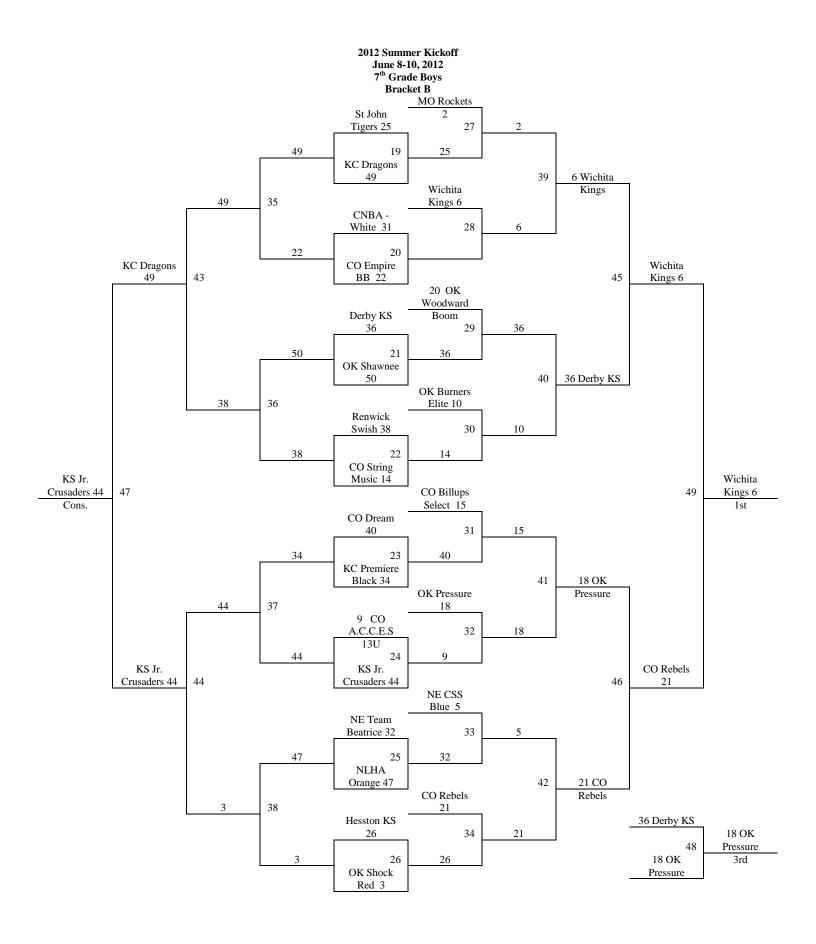
Games played at Campus High School, Haysville Middle School, and Haysville Middle School West in Haysville, KS. Games also played at the Farha Center (YMCA) in Wichita, KS.

Please visit www.mayb.com to ensure you are looking at the most up to date schedule!

## 2012 Summer Kickoff June 8-10, 2012 7<sup>th</sup> Grade Boys

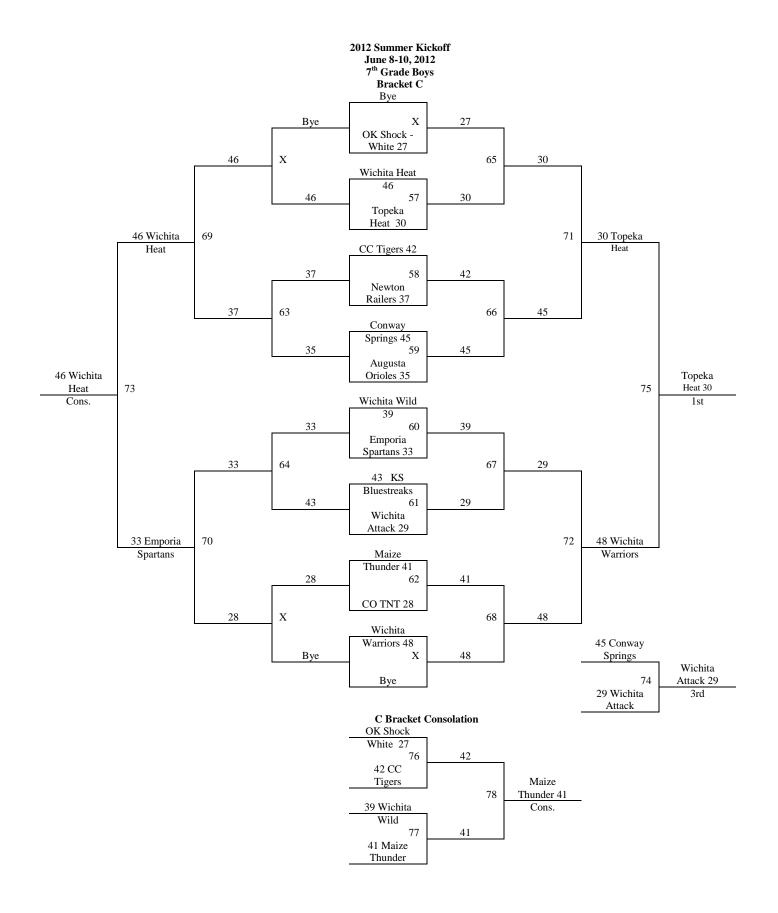
#### **Bracket A**





2012 Summer Kickoff June 8-10, 2012 7<sup>th</sup> Grade Boys Bracket B - consolation





## 2012 Summer Kickoff June 8-10, 2012 7<sup>th</sup> Grade Girls

Pool A	W	L	Pool B	$\mathbf{W}$	L	Pool C	$\mathbf{W}$	L
1. OK Ultimates	I	II	5. Wichita Thunder		III	9. OK Swarm Pride 2017		III
2. Wichita Shox	I	II	6. OK Stars	I	II	10. MO Lady Sting	I	II
3. OK PWP	III		7. KS Eclipse Sparq	III		11. Wichita Dazzle	III	
4. KS Force	I	II	8. CO Jaguars	II	I	12. NE Heat	II	I

Pool D	$\mathbf{w}$	L	Pool E	$\mathbf{w}$	L	Pool F	$\mathbf{w}$	L
13. Team Maximize		III	17. NE Jr. Huskies	II	I	21. KS Scorchers		III
14. Western IA Express White	I	II	18. OK Burners		III	22. OK X	I	II
15. OK Swarm Elite 2017	II	I	19. CO EJ Hoops	I	II	23. TX Lil Ladyz	III	
16. MO Eclipse Red	III		20. MO Boley Select	III		24. MO Running Angels Gold	II	I

Pool G	$\underline{\mathbf{W}}$	L	Pool H	<u>W</u>	L	Pool I	$\underline{\mathbf{W}}$	L
25. KS Xplosion	II	I	29. Wichita Grizzlies		III	33. KS Storm	II	I
26. Trinity Celtics	I	II	30. Manhattan Lady Cats	III		34. Olpe KS	II	I
27. KS Lady Panthers		III	31. OK Focus	I	II	35. KS Traveling Troopers		III
28. OK Federal Lady Ballerz	III		32. Western IA Express Black	II	I	36. Gardner Blazers	II	I

Pool J	W	L
37. KS Dream Team		IIII
38. MoKan Eclipse Black	I	III
39. KS XTreme	III	I
40. OKC Drive	III	I
41. CO 5280 Hoops	III	I

All games played at Augusta HS, Circle HS and Circle MS. The top 2 teams in pools A-F to Bracket A. Others to Bracket B. The top 2 teams in pools G-J to Bracket B. Others to Bracket C. Tie Breaker – 2 way – Head to Head; 3 way – Coin Flip

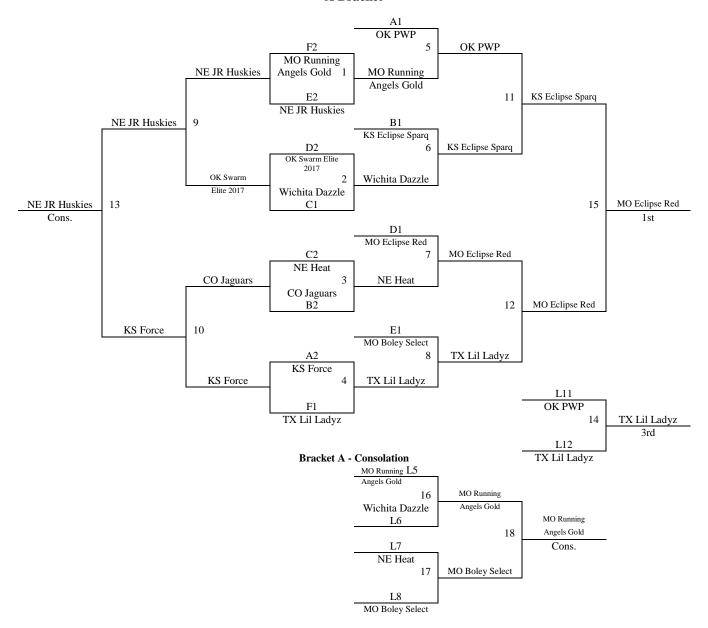
## 2012 Summer Kickoff June 8-10, 2012 7<sup>th</sup> Grade Girls

Friday	Augusta HS 1	Augusta HS 2	Circle HS 1	Circle HS 2	Circle MS 2
3:15	37- <mark>38</mark>	39- <mark>40</mark>	<mark>25</mark> -26	27- <mark>28</mark>	-
4:20	29- <mark>30</mark>	31- <mark>32</mark>	9- <mark>10</mark>	<mark>11</mark> -12	-
5:25	13- <mark>14</mark>	15- <mark>16</mark>	<mark>17</mark> -18	19- <mark>20</mark>	-
6:30	37- <mark>39</mark>	38- <mark>41</mark>	9- <mark>11</mark>	10- <mark>12</mark>	-
7:35	5- <mark>6</mark>	<mark>7</mark> -8	<mark>1</mark> -2	<mark>3</mark> -4	-
8:40	<mark>25</mark> -27	26- <mark>28</mark>	21- <mark>22</mark>	35- <mark>36</mark>	-
9:45	38- <mark>40</mark>	37- <mark>41</mark>	<mark>17</mark> -19	18- <mark>20</mark>	-
Saturday	Augusta HS 1	Augusta HS 2	Circle HS 1	Circle HS 2	Circle MS 2
8:00	13- <mark>15</mark>	14- <mark>16</mark>	23-24	33-34	-
9:05	29-31	<del>30</del> -32	37- <mark>40</mark>	<del>39</del> -41	_
10:10	1-3	2-4	33-35	34- <mark>36</mark>	_
11:15	17- <mark>20</mark>	18- <mark>19</mark>	21- <mark>23</mark>	22-24	_
12:20	5- <mark>7</mark>	6-8	13- <mark>16</mark>	14- <mark>15</mark>	-
1:25	29- <mark>32</mark>	<del>30</del> -31	25- <mark>28</mark>	<mark>26</mark> -27	-
2:30	38- <mark>39</mark>	40- <mark>41</mark>	33- <mark>36</mark>	<mark>34</mark> -35	-
3:35	9- <mark>12</mark>	10- <mark>11</mark>	21- <mark>24</mark>	22- <mark>23</mark>	-
4:40	5- <mark>8</mark>	6- <mark>7</mark>	1- <mark>4</mark>	2- <mark>3</mark>	-
5:45	G19	G49	G21	G22	G20
6:50	G1	G2	G3	G4	G25
7:55	G23	G50	G24	G27	G26
9:00	G5	G6	G30	G29	G28
10:05	G9	G10	G7	G8	G51
Sunday	Augusta HS 1	Augusta HS 2	Circle HS 1	Circle HS 2	Circle MS 2
8:00	G52	G53	G42	G43	G44
9:05	G31	G32	G33	G34	G45
10:10	G35	G36	G55	G13	G54
11:15	G11	G12	G46	G58	G47
12:20	G16	G17	G37	G59	-
1:25	G14	G39	G56	G38	G48
2:30	G15	G18	G57	G60	-
3:35			G41	G40	-

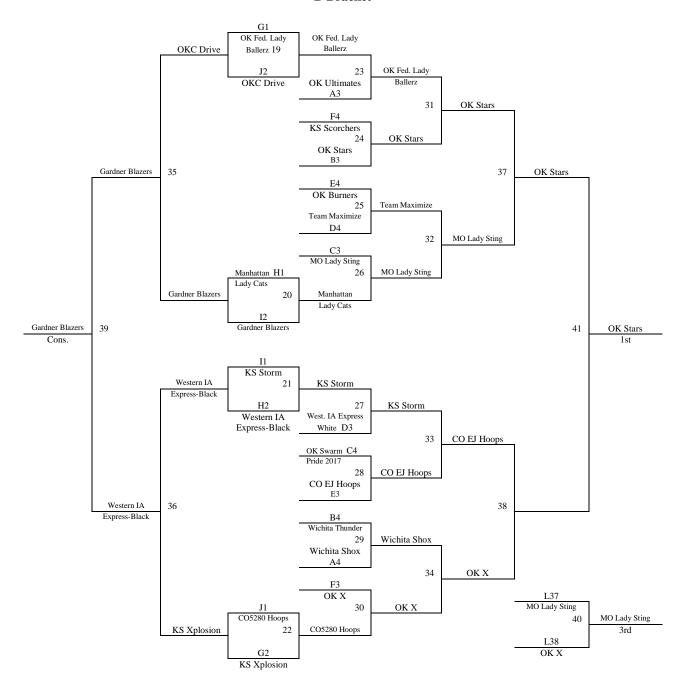
Games played at Augusta High School in Augusta, KS. Games also played at Circle High School in Towanda, KS. Games also played at Circle Middle School in Benton, KS.

Please visit <a href="www.mayb.com">www.mayb.com</a> to ensure you are looking at the most up to date schedule!

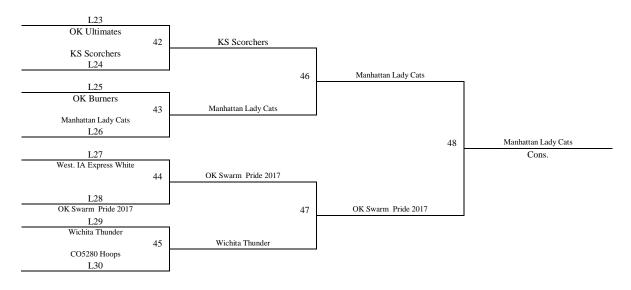
## 2012 Summer Kickoff June 8-10, 2012 7<sup>th</sup> Grade Girls A Bracket



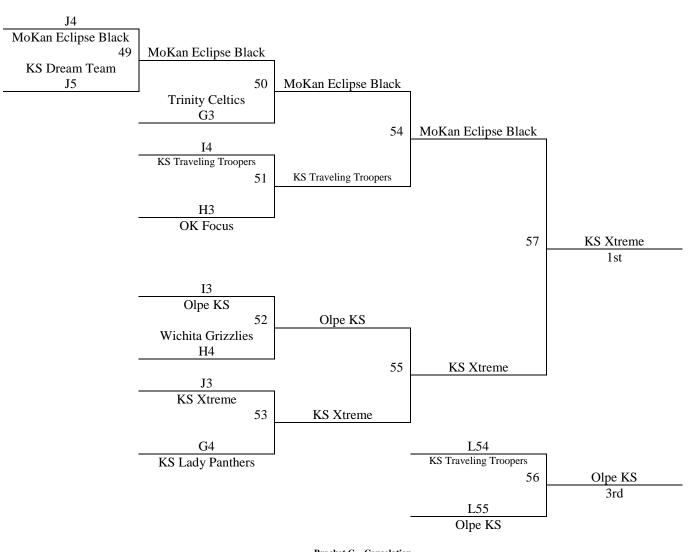
## 2012 Summer Kickoff June 8-10, 2012 7<sup>th</sup> Grade Girls B Bracket



## 2012 Summer Kickoff June 8-10, 2012 7<sup>th</sup> Grade Girls B Bracket – Consolation



## 2012 Summer Kickoff June 8-10, 2012 7<sup>th</sup> Grade Girls C Bracket



Bracket C - Consolation



## **Gym Directions 2012**

## PLEASE ALLOW PLENTY OF TRAVEL TIME TO YOUR FIRST GAME: ROAD CONSTRUCTION MAY SLOW DOWN TRAVEL.

Below are directions to our various playing sites for 2012. Kansas is a rural state, so remember some driving time is required. Allow time when locating your game site. If you have specific questions please do not hesitate to call our offices at 316-284-0354 and do not hesitate to ask local people for directions. All directions are from I-135 North & South from Wichita to Salina. There are shorter ways if you take smaller highways.

## Andover:

Andover High School: 1744 N. Andover Rd. Andover, KS 67002
From the west take 21<sup>st</sup> St. out of Wichita east into Andover-to-Andover Road. Turn right (south) for 4 blocks and you will see the high school on the east side of the road.

From the north: take I-135 south to the 29<sup>th</sup> St./K-96 exit. Go east on K-96 bypass to 21<sup>st</sup> St., turn east (left) and go to Andover Road. Turn right (south) for 4 blocks and you will see it on the east side of the road.

#### Andover Central High School: 603 E. Central Andover, KS 67002

From the west: take Central St. out of Wichita into Andover. Go 2 blocks east of Andover Road and the school is on the south side of the street.

From the north: take I-135 south to the 29<sup>th</sup> St./K-96 exit. Go east on K-96 bypass to 21<sup>st</sup> St., turn east (left) and go to Andover Road. Turn right (south) and go 2 miles to central. Turn left (east) for 2 blocks and you will see the school on the south side of the road.

## Augusta:

## Augusta High School: 2020 Ohio.

From North I-35 take Exit 11A to El Dorado on HW 254. Right after Towanda take Ohio St Exit South towards Augusta. You will see signs. HS is on East side of road.

### Bel Aire:

## Sunrise Christian Academy (Bel Aire, KS): 5500 E. 45<sup>th</sup> St. N, Bel Aire, KS 67220

From the North or South: Take I-135 to KS-254 exit 11A on the left to El Dorado, Take the 45th St. ramp to Hillside Ave. Turn slight onto E 45<sup>th</sup> N.

From El Dorado, Sunrise is 10-15 miles west and south of El Dorado. From 254 turn south on Exit 61, Woodlawn. South to 45<sup>th</sup> St. to Sunrise Christian Academy (underneath the water tower).

### **Benton: (Circle Middle School)**

Circle MS: 14697 West SW 20<sup>th</sup>, Benton, KS 67017 (If map-questing, this gym is technically in BENTON) If coming from the North on I-135: Take exit 14. Take a left on 61 st ST leads to ramp for Hwy 254. Take HWY 254 to Benton exit. Turn South into town. Turn right at the first opportunity.

If coming from the South on I-135: Take exit 11A (Hwy 254). Take HWY 254 to Benton Exit. Turn South into town. Turn right at the first opportunity. Located on the far west side of Benton. Can see the school from HWY 254. New brick building.

### El Dorado:

## El Dorado HS/Rec. Center: 401 McCollum Rd. El Dorado, KS 67042

As you enter town on Central travel East to Main St. North on Main Street to the North edge of town. East on McCollum. If construction on McCollum, turn right one block south of McCollum. PARK IN WEST PARKING LOT BY THE HIGH SCHOOL ENTRANCE.

#### Halstead:

## Halstead Middle School(2 Gyms)-Halstead High School (2 Gyms)- Same Campus

4 Gyms located in Halstead.(520 W. 6<sup>th</sup>, Halstead, KS)
Take Highway 50 exit west from I-135. Take the Halstead exit by the cemetery. This road becomes Halstead Main Street. Stay on Main until 4 way stop. Turn West on 6th St. at the 4 way stop. You will see the schools on the south side of the road.

## **Hesston:**

#### Hesston HS: 200 N. Ridge Rd. Hesston, KS 67062

From I-135, Exit 40 west to Ridge Road. Turn south 4-5 blocks. High School is on east side of road.

#### Hesston MS: 100 N. Ridge Rd. Hesston, KS 67062

From I-135, Exit 40 west to Ridge Road. Turn south 5-6 blocks. Middle School is south of High School.

#### Hesston College: 325 College Dr. Hesston, KS 67062

From I-135, Exit 40 west to Ridge Road. Turn south completely through town. Turn west on Hickory to the west edge of town. Turn back to the north on last block in town. College gyms are about 4 blocks north. Use parking lot north of baseball field.

#### Hillsboro:

If coming from the North on I-135 take exit 60 east 23 miles to Hillsboro. Gyms are on southeast side of town.

If coming from the south on I-135 take exit 33 Highway 50 east . Then approximately 12 miles to Hillsboro exit. Take left onto 13 mile road (also known as Indigo Rd). Heading north, it is 13 miles from the Hillsboro exit to Hillsboro. From the 4-way stop upon reaching Hillsboro, head east towards gyms on the southeast side of town.

#### Tabor College: 400 S. Jefferson Hillsboro, KS 67063

Tabor is located on D street

#### Hillsboro High School: 500 E. Grand Hillsboro, KS 67063

Hillsboro is a small town so anyone can tell you where gyms are. Tabor is located on D street and the high school is 2 blocks north of Tabor's main gym.

#### **Hutchinson:**

Hutchinson High School (Salthawk Activity Center #1 & #2): 1401 N. Severence. Hutchinson, KS 67501
Coming from the north take Highway 61 exit 58 to Hutchinson. From south or east from I-35 take Exit 30 by the Newton hospital. Take Highway 50 west to Hutchinson. Coming from the west follow Highway 50 to Hutchinson. If your coming from the east or the west turn North on Highway 61. From Highway 61 continue until 11<sup>th</sup> Avenue. Take 11<sup>th</sup> Avenue west to Severance. Turn north 1 block.

South gym & HS 1 & 2 enter through new High School building on north side of street.

**North gym:** Just a little north of the Activity Center. Continue north on Severence until 14<sup>th</sup> St and gym is on the west side of the road.

**Hutchinson 7<sup>th</sup> Center: 210 E. Avenue A. Hutchinson, KS 67501** Follow directions to Hutchinson then follow Highway 61 to Avenue A. Go West on Avenue A. The address is 210 E. Avenue A and will be 2 blocks shy of Main St.

**Hutchinson 8<sup>th</sup> Center: 200 W. 14<sup>th</sup> Avenue Hutchinson, KS 67501**. Follow directions to Hutchinson and then follow Highway 61 to 11<sup>th</sup> St. turn left (west). Go to Main St. and go north to 14<sup>th</sup> St. Turn right.

**Hutch Elementary (Morgan Elementary School) 100 West 27<sup>th</sup> Avenue, Hutchinson, KS 67501** Follow directions to Hutchinson and then follow Highway 61 to E 30<sup>th</sup> Ave. continue west, turn left on N. Adams St. the school will be on the left.

#### Maize:

### Maize Central Elementary School: 304 W Central St., Maize, KS 67101

**From US 54/Kellog**g head north on Maize Rd. <u>about 8 miles.</u> Turn west on 45<sup>th</sup> St. N. (Due to closing of Maize Rd. between 45<sup>th</sup> St. N. and 53<sup>rd</sup> St. N., drive 1 mile. Turn north onto 119<sup>th</sup> St for about ½ a mile. Turn east onto Central St., drive for about ¼ a mile. The school will be on the north side of the road, follow the school road around to the back. Entrance to the gym is on the northeast side.

**From I-135** take 235 West. This exit is located on the north side of Wichita and is exit #11B. From 235 take exit 13, 96 West. This will take you towards Hutchinson. Go 8 miles on 96W and then take the Maize exit. After exiting 96 turn left under the overpass to 4 way stop and turn left at 4 way stop. You should now be heading south on Maize Road for approximately 1 mile to get to Central Ave. in Maize. Turn right and you will be at Central Elem.

Maize High School: 11600 W 45th St N. Maize, KS 67101

**From US 54/Kellogg** head north on Maize Rd. <u>about 8 miles.</u> Turn west on 45<sup>th</sup> St. and drive about 1/2 mile, the school is located on the north side of 45<sup>th</sup> St. At MHS do not park up front. You will be ticketed. Entrance is on east side of HS. Be aware of the one-way entrances to parking.

**From I-135** take 235 West. This exit is located on the north side of Wichita and is exit #11B. From 235 take exit 13, 96 West. This will take you towards Hutchinson. Go 6 miles on 96W and then take the Ridge Rd. exit. After exiting 96W, turn left under the overpass, go south on Ridge Rd about 1 mile to 37<sup>th</sup> St. N. (There is a Kwik Shop located on the southeast corner of the intersection). Turn west onto 37<sup>th</sup> St., drive 2 miles to Maize Rd. Turn north onto Maize Rd. and drive 1 mile to 45<sup>th</sup> St. N. Turn west on 45<sup>th</sup> St. N. and drive about 1/2 mile, the school is located on the north side of 45<sup>th</sup> St. At MHS do not park up front. You will be ticketed. Entrance is on east side of HS. Be aware of the one-way entrances to parking.

#### Maize Middle School: 4600 N. Maize Rd. Maize, KS 67101

From US 54/Kellogg head north on Maize Rd. about 8 miles. Turn east on 45<sup>th</sup> St. N. The school is located on the corner of Maize Rd. and 45<sup>th</sup> St. N.

**From I-135** take 235 West. Use the same directions as Maize High School. Maize Middle School is located at the corner of Maize Rd. and 45<sup>th</sup> St. N.

#### Maize South High School: 3701 N. Tyler, Wichita, KS 67205

**I-135 North or South**, take exit 11B for I-235/96. Merge onto I-235 S. Take exit 13 for 96 West toward Valley Center/Hutchinson. Keep left at the fork to continue toward KS-96 W and merge onto KS-96W. Take the Ridge Rd. exit and turn left and head South on Ridge Road. Turn right at W 37<sup>th</sup> St. N. Turn left at N. Tyler Road. School is on your right when looking south. Use first entrance on the right to enter to the High School.

#### Marion:

#### Marion Activity/Aquatic Center: 102 N. Thorpe St. - Two Courts at this facility - Marion, KS 66861

Follow instructions to Hillsboro and then go east 9 miles either on Highway 56 or D Street in Hillsboro. D Street becomes Marion's Main Street. Stay on Main St., schools are on east side of town. School is at Main and N.Thorpe

#### Marion Elementary School: 1400 E. Lawrence Marion, KS 66861

Follow instructions to Hillsboro and then go east 9 miles either on Highway 56 or D Street in Hillsboro. D Street becomes Marion's Main Street. Stay on Main St., schools are on east side of town. Elementary school is east of High School 6-8 blocks, turn left on Coble from Main, turn right on Lawrence or Denver-gym is on north side of school complex.

#### **Newton:**

## Bethel College: 300 E 27th St Newton, KS 67114

Exit 34 south on Main 2-3 blocks. School on east side of road.

## Newton HS 900 W. 12th Newton, KS 67114

Exit 34 south on Main to 12<sup>th</sup> St. West on 12<sup>th</sup> high school on north side of road. Use Boyd Avenue to west of high school to get to the north entrance of the school. Park in lot Northwest of the school. Use North entrance.

## Lindley Hall behind Santa Fe Middle School 130 W. Broadway Newton, KS 67114

Exit 31 from the South and Exit 31 from the North, use roundabout, head west on Broadway. Cross Main Street 1 block. Santa Fe MS is on north side of road. Turn north on Poplar.

## Chisholm Middle School: 900 E. 1st Street Newton, KS 67114

Exit 31 from North or South. From North exit, use roundabout and continue south on access road next to highway. Come to second roundabout, head west on 1<sup>st</sup> street, Chisholm will be on your right. From South exit, use roundabout and head west on 1<sup>st</sup> Street, Chisholm will be on your right.

#### Nickerson:

#### Nickerson High School 305 S. Nickerson

Follow directions to Hutchinson High School then go west on 11<sup>th</sup> to Main. Turn south on Main to 5<sup>th</sup> St. (Highway 96) then go west to Nickerson. In Nickerson, turn left at stoplight. Turn right at north edge of school. Gyms are behind the school.

# Towanda:

Same exits as El Dorado, Towanda is 5-6 miles west of El Dorado just off of 254. From 135 on 254 heading towards El Dorado, take River Valley Rd to Towanda and East thru town.

#### Circle HS: 905 Main Street Towanda, KS 67144

From El Dorado to Towanda take 254 West to Ohio St Exit. Look for Towanda sign, take right on to Main St and head West to school. HS on South side of road. A little tricky exit here.

## Wichita:

#### Bishop Carroll High School: 8101 W. Central Avenue. Wichita, KS 67212

From I-135 take I-235 West-Exit #11B. Stay on 235 to Central St. exit-follow signs to Central-turn west on Central. BCHS is approximately 2 miles on the south side of the road Enter gyms on west side of school.

#### Farha Center: 3405 S. Meridian Wichita, KS 67217

From US 54/ Kellogg travel south on I-235 to the S. Meridian exit, then turn North on S. Meridian to YMCA entrance, turn West, follow the long winding road to the Farha Center. (Farha Center is located to the West of the YMCA center, they are two different buildings)

## Campus High School 2100 W. 55th St. South. Wichita, KS 67217

I-135 North or South to 47<sup>th</sup> St South Exit. Go West on 47<sup>th</sup> Street 2 miles to South Meridian. Go South on Meridian 1 mile. East on 55<sup>th</sup> Street South to gym parking lot.

#### Haysville Middle School: 900 W Grand Avenue. Haysville, KS 67060

I-135 North or South to 47<sup>th</sup> Street South exit, west on 47<sup>th</sup> Street 2 miles to South Meridian. South on Meridian 3 miles. East on Grand Avenue (71<sup>st</sup> Street South) ½ mile. Haysville MS is on the north side of the street.

#### Haysville West Middle School: 1956 W. Grand Ave. Haysville, KS 67060

<u>I-35</u> North or South to the Haysville Exit, West on 71<sup>st</sup> St. (Grand Ave.) approximately 4 miles past S. Meridian Avenue, Haysville West Middle School will be on the North side.

<u>I-135</u> South continue on to <u>I-35</u> to the Haysville Exit, West on 71<sup>st</sup> St. (Grand Ave.) approximately 4 miles past S. Meridian Avenue. Haysville West Middle School will be on the North side.

#### Kapaun Mt. Carmel High School: 8506 East Central Avenue, Wichita, KS 67206

If coming from the North on I-135 Take exit 10 to merge onto KS-96 E, take the Rock Rd exit, turn right onto N Rock Rd, Drive North until Central, turn left and head east on Central. School will be on the North (left) side of the road. If coming from the South on I-35 take exit 50 to merge onto US-400 E/ US-54 E/E Kellogg Ave., turn left onto S. Webb Rd., turn left onto E. Central Ave., the school will be on the right.

#### Wichita Independent HS: 8317 East Douglas Ave. Wichita, KS 67207

From the North: Heading south on I-135 take exit 6A to merge onto US-400 E/US-54 E/E Kellogg Ave toward Kellogg Ave., take the exit toward Towne East Drive/ Armour/ Rock, merge onto E Kellogg St, turn left onto S. Rock Rd., turn right onto E Douglass Ave.

From the South: Heading north on I-35 take exit 50 to merge onto US-400 W/US-54 W/E Kellogg Ave. toward Wichita, exit onto E. Kellogg St., turn right onto S. Rock Rd., turn right onto E. Douglas Ave.

## Wichita Trinity Academy HS: 12345 E. 21st St. N. Wichita, KS 67206

From the North: Heading South on I-135 merge onto KS-96 E. via exit 10. Take the 21<sup>st</sup> St. exit, turn left onto E. 21<sup>st</sup> St. N. Look for school on the south side of the street.

From the South: Heading North on I-35 take exit 53 toward KS-96/Wichita, merge onto KS-96W. Take the 21<sup>st</sup> St. exit, turn right onto E. 21<sup>st</sup> St N. Look for school on the south side of the street.